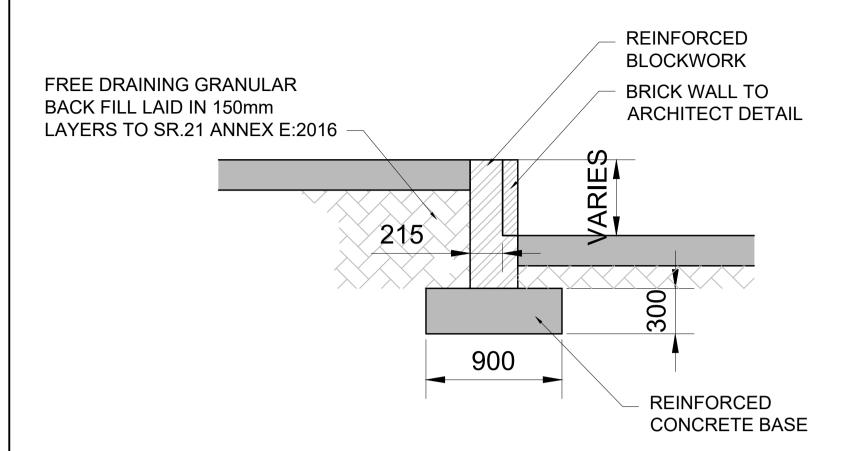
(**C**)
RETAINING WALLS AT TRIPLEX UNITS ADJACENT TO SOUTH EDGE OF TOW



BRICK WALL TO FREE DRAINING GRANULAR ARCHITECT DETAIL BACK FILL LAID IN 150mm LAYERS TO SR.21 ANNEX E:2016 215 900 REINFORCED CONCRETE **BLOCKWORK BELOW** (600mm - 1000mm GROUND LEVEL - TO RETAINING HEIGHT) ARCHITECT DETAIL

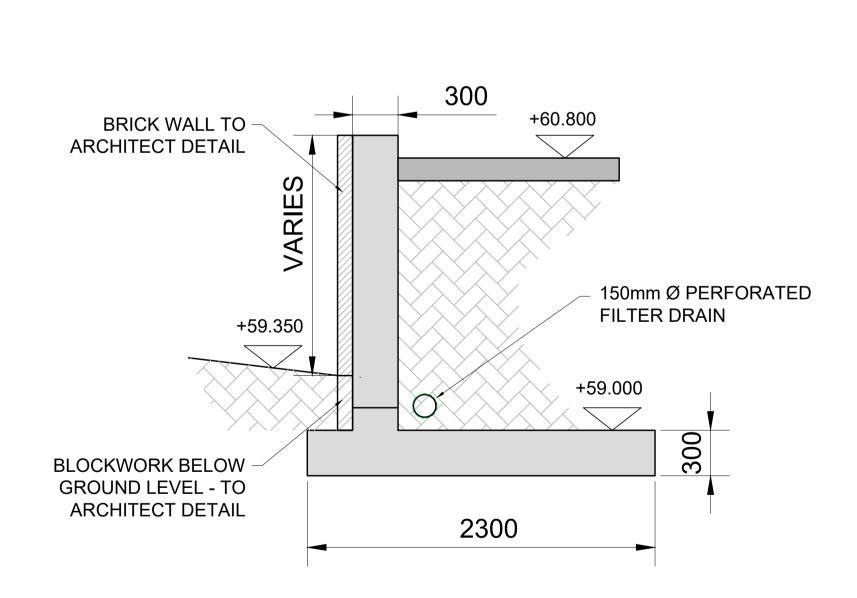
FOXBOROUGH ROAF NOTES RETAINING WALL DETAILS SUBJECT TO DETAILED DESIGN LYNCHES PARK

TYPICAL BOUNDARY SECTION AT STEP - (B) TRIPLEX UNITS ADJACENT TO SOUTH EDGE OF TOW RETAINING HEIGHT 0 - 600 mm

Scale: 1/25 @ A1, 1/50 @ A3

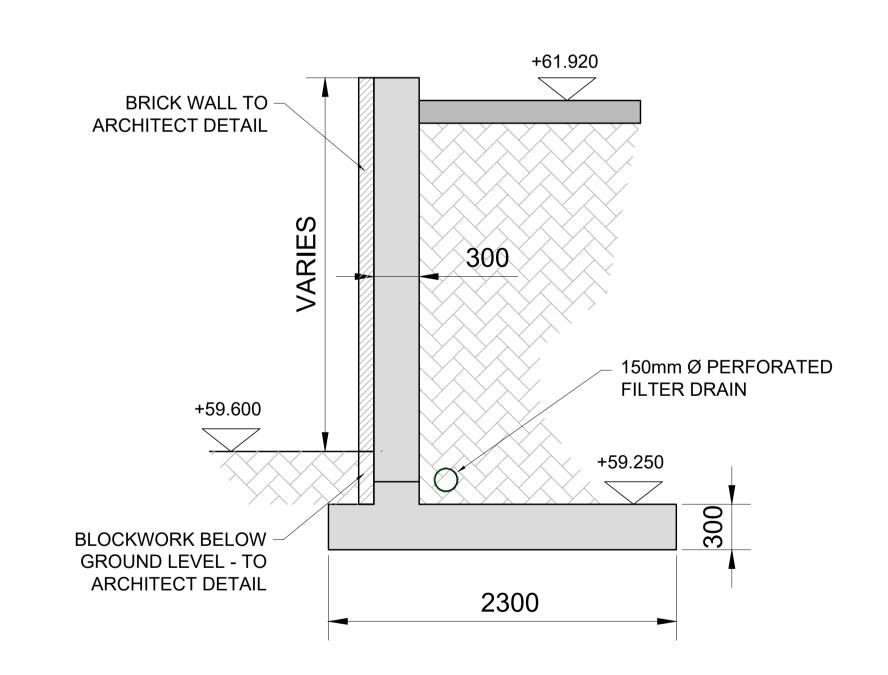
TYPICAL BOUNDARY SECTION AT STEP (B) TRIPLEX UNITS ADJACENT TO SOUTH EDGE OF TOW RETAINING HEIGHT 600 - 1000 mm

Scale: 1/25 @ A1, 1/50 @ A3



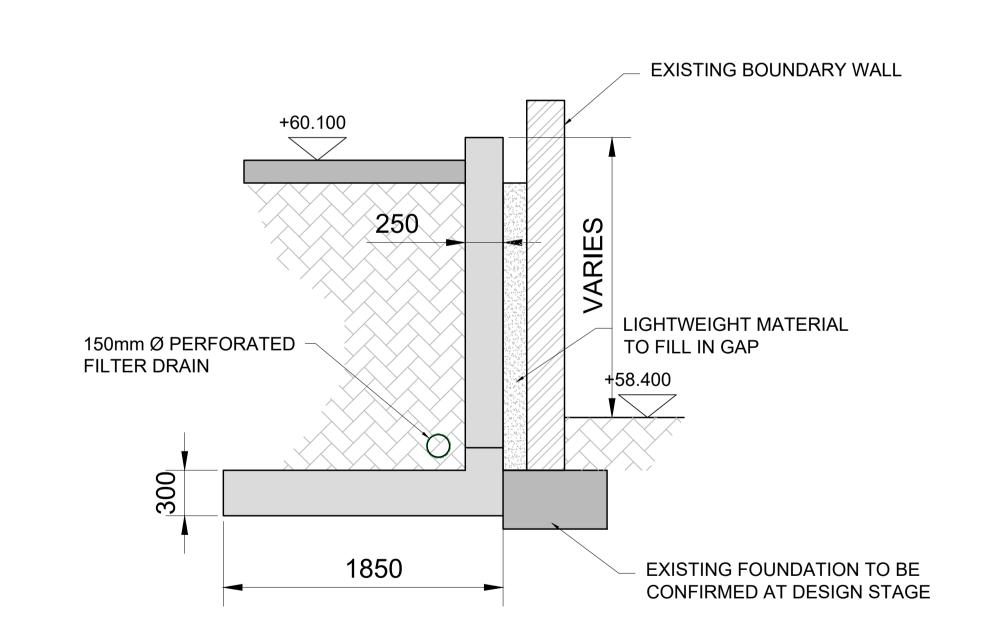
TYPICAL BOUNDARY SECTION - (A) SOUTH OF ESB COMPOUND AREA

Scale: 1/25 @ A1, 1/50 @ A3



TYPICAL BOUNDARY SECTION - (C) WEST OF SITE 5A, SOUTH OF NLS

Scale: 1/25 @ A1, 1/50 @ A3



TYPICAL BOUNDARY SECTION - (D) WEST OF SITE 5B Scale: 1/25 @ A1, 1/50 @ A3

KSG5-RPS-ZZ-XX-DR-C-20005.dwg

South Dublin County Council

(i) Hard copies, dwf and pdf will form a controlled issue of the drawing. All other formats (dwg etc.) are deemed to be an uncontrolled issue and any work carried out based on these files is at the recipients own risk. RPS will not accept any responsibility for any errors from the use of these files, either by human error by the recipient, listing of the un-dimensioned measurements, compatibility with the recipients software, and any errors arising when these files are used to aid the recipients drawing production,

(ii) DO NOT SCALE, use figured dimensions only.

(iii) This drawing is the property of RPS, it is a project confidential classified document. It must not be copied used or its contents divulged without prior written consent. The needs and expectations of client and RPS must be considered when working with this drawing.

(iv) Information including topographical survey, geotechnical investigation and utility detail used in the design have been provided by others.

S5 P01 26.02.25 S ISSUE FOR PLANNING Model File Identifier Rev Date Amendment / Issue (v) All Levels refer to Ordnance Survey Datum, Malin Head.

File Identifier

1/25 @ A1 **KISHOGE PART 10 APPLICATION** 1/50 @ A3 Created on SITE 5 01.09.24 RETAINING WALL TYPICAL DETAILS 1 of 1

CYAL50360216 ©Tailte Éireann. All rights reserved.